Parking & Traffic Schemes - Feasibility Design



CH2M was commissioned by West Sussex
County Council (WSCC) to investigate various
parking and traffic flow issues in the Hassocks
and Keymer area.

These concerns were identified in a report prepared by the Hassocks Parish Council Parking Working Group titled: Parking and Traffic Flow.

In the Autumn of 2014, a joint site visit was conducted with local parish members and WSCC highway officers to discuss the findings of the report and review conditions in the study area.

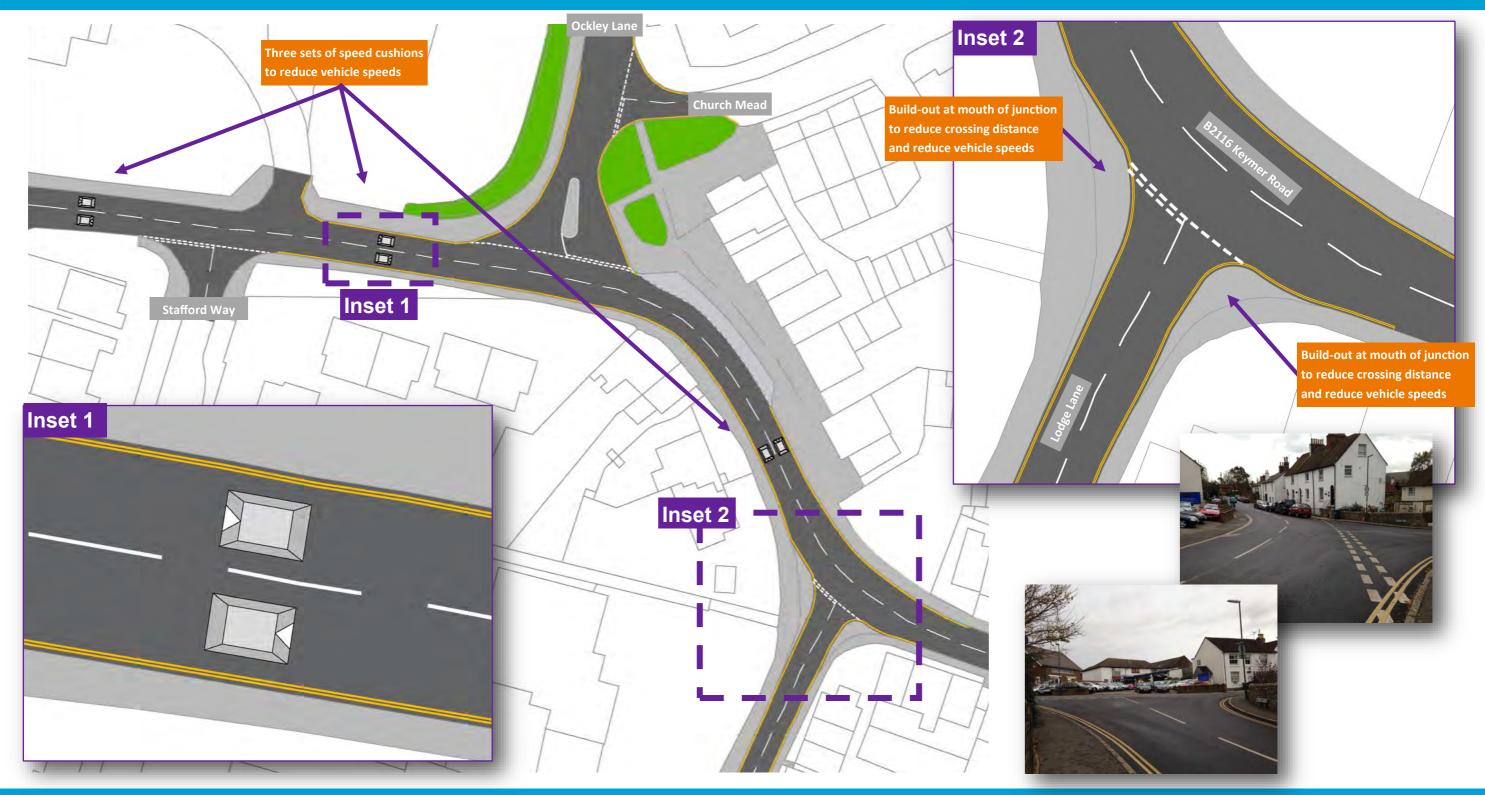
In June last year, following the development of an initial set of options, a meeting was held at the Town Hall with WSCC and the Parish Council members to discuss the proposals.

Based on the feedback received, the proposals were refined and a final set of schemes were submitted in June 2015.









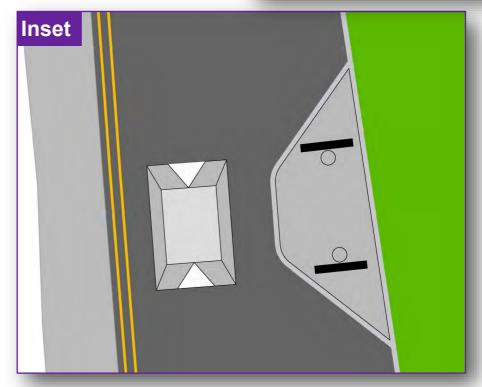








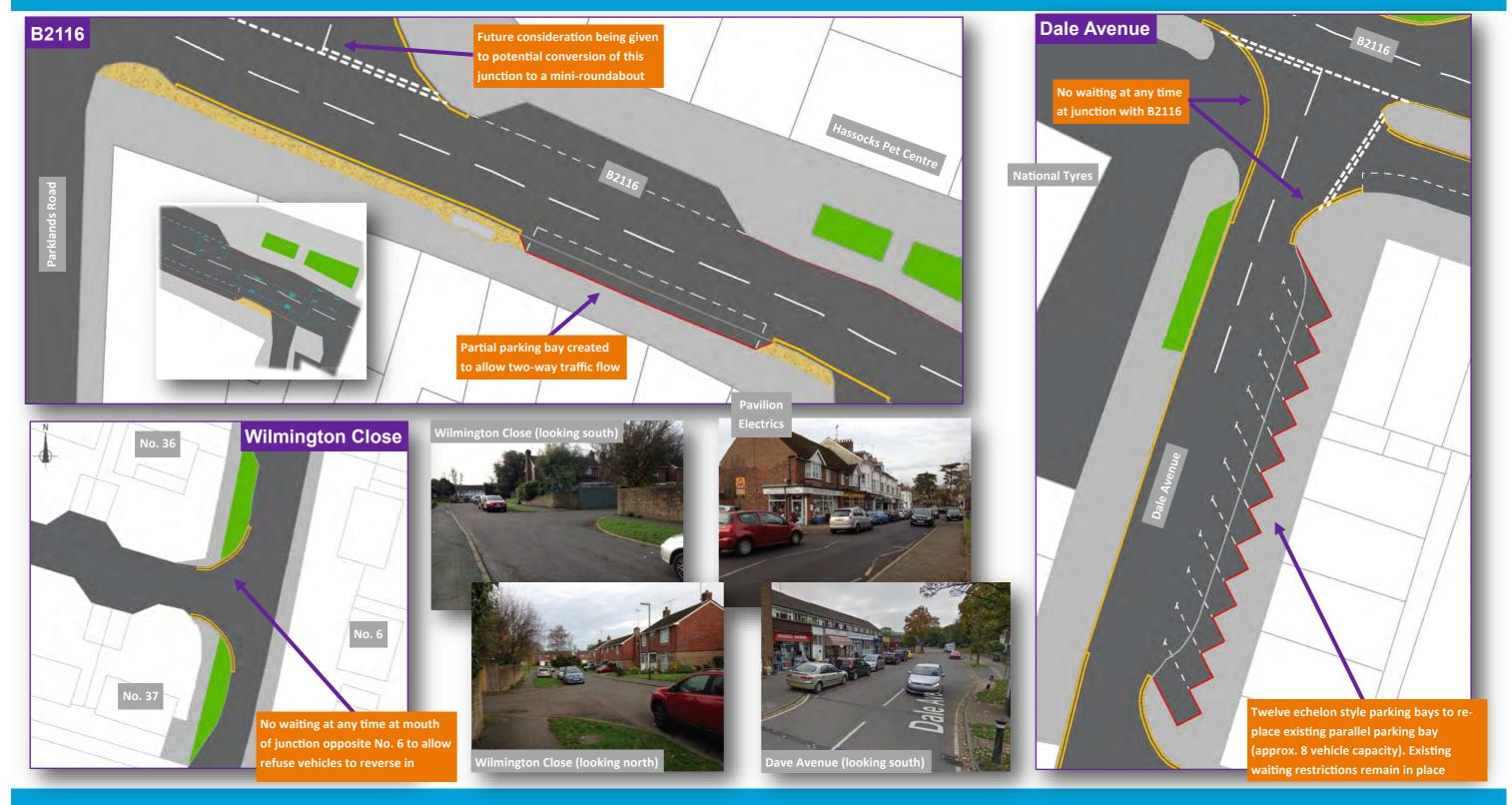


















ch2m:



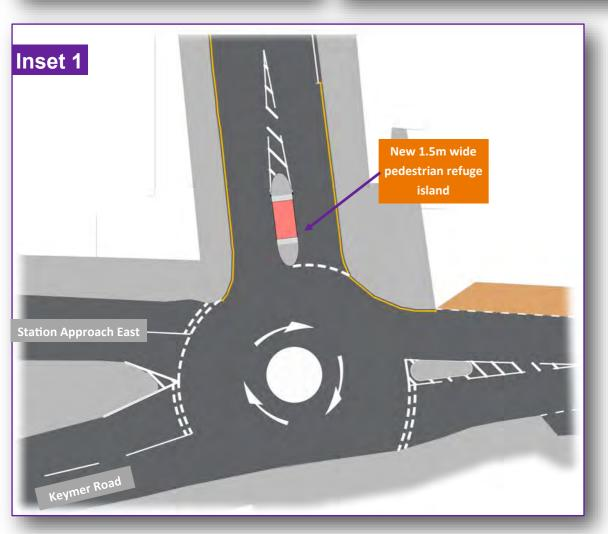


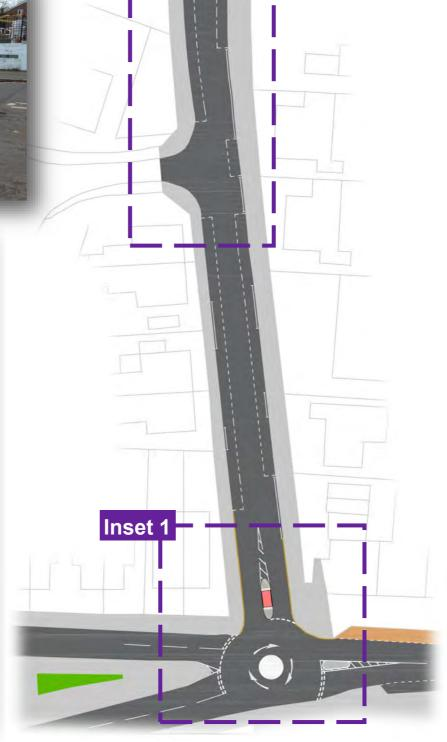


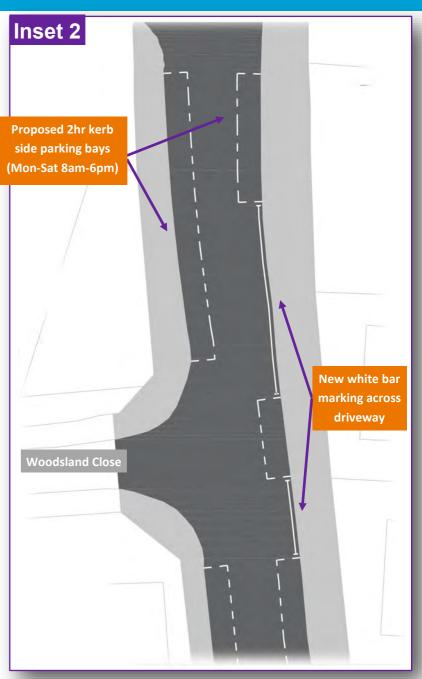
















Area 5 - North Court & Stanford Avenue

ch2m:





